

FLOOD ZONE DETERMINATION REPORT Powered by Western Technologies Group

A MyFloodStatus Certified Flood Zone Determination Report provides:

- ✓ The parcel boundary
- ✔ Aerial imagery showing the structure location
- ✓ FEMA Current Effective Flood Insurance Rate Map (FIRM)
- ✓ FEMA Preliminary Flood Insurance Rate Map (where available)
- ✓ Current Letter of Map Change (LOMC)

Flood Zone Determination Reports identify if any insurable structures are in contact with a high-risk flood zone, also known as a Special Flood Hazard Area (SFHA or 100-Year Flood Zone). If such contact exists, flood insurance is required when obtaining a federally backed loan.

Having a SFHA on your lot only DOES NOT mean that flood insurance is required; The insurable structure(s) must be contacted by the SFHA.

MyFloodStatus Flood Zone Determination Reports are based on the current Effective FIRM and are valid until any changes are made to the FIRM or the structure.

Where available, MyFloodStatus will also provide a Preliminary FIRM. This is an advisory map only; It does not affect flood insurance but can provide a good indication of potential changes in future flood status.

MyFloodStatus prides itself on ensuring our clients understand the report we produce. The experts in our Flood Resource Center are available to answer any questions you might have regarding your report and can provide guidance on any potential next steps available to you.

MyFloodStatus is powered by WTG, a full-service provider. Where there is a potential to remove the structure from the SFHA via an elevation certificate (EC) and Letter of Map Change (LOMC), WTG can help.

Contact Us at 855-653-5663 or info@myfloodstatus.com



DEPARTMENT OF HOMELAND SECURITY

Federal Emergency Management Agency

STANDARI	FLOOD HAZAF	RD DETERMINATION FO	ORM (SFF	IDF)	Expires: 10/31/18	
		SECTION I - LOAN INFORMAT	ION			
1. LENDER/SERVICER NAME AND ADDRESS		2. COLLATERAL DESCRIPTION (Building/Mobile Home/Property) 10 Main Dr (<i>Name and Address Details Changed for Privacy</i>) Medford (Middletown Township), NJ 07718-1737 Owner: Sam & Joy Vincenti Block: 305 Lot: 102.17 +Census Tract Data: St 34 Co 035 MSA 35614 Tr 8007+				
3. LENDER/SERVICER ID #	4. LOAN IDENTIFIER		5. AMOUNT OF FLOOD INSURANCE REQUIRED			
		SECTION II				
A. NATIONAL FLOOD INSUF	RANCE PROGRAM (N	FIP) COMMUNITY JURISDICTIO	N			
-		ounty(ies) mouth	3. State	4. NFIP Con 340313	nmunity Number	
B. NATIONAL FLOOD INSUF	RANCE PROGRAM (N	FIP) DATA AFFECTING BUILDII	NG/MOBILE	HOME		
1. NFIP Map Number or Community-Panel Number (Community name, if not the same as "A") 34025C0062F		2. NFIP Map Panel Effective / Revised Date 09/25/2009	3. Is there NO YES	a Letter of Map Change (LOMC)? (If yes, and LOMC date/no. is available, enter date and case no. below).		
4. Flood Zone X*		5. No NFIP Map	Date		Case No.	
C. FEDERAL FLOOD INSUR	ANCE AVAILABILITY	(Check all that apply.)				
 Federal Flood Insurance Federal Flood Insurance 	·	nity participates in the NFIP).		ogram 🗌	Emergency Program of NFIP	
	•	Resources Area (CBRA) or Other	•	ed Area (OPA)	. Federal Flood Insurance	
CBRA/OPA Designation	on Date:					
D. DETERMINATION						
IS BUILDING/MOBILE HOME If yes, flood insurance is requi		HAZARD AREA (ZONES CONT.	AINING THE	LETTERS "A	A" OR "V")? YES X NO	
		aster Protection Act of 1973. Plea	ase note, the	risk of floodin	g in this area is only reduced,	
This determination is based or information needed to locate tl	•	nap, any Federal Emergency Mar ne on the NFIP map.	nagement Ag	ency revisions	s to it, and any other	
E. COMMENTS (Optional)						
		DISASTER PROTECTION ACT OF 19				
·	ppears on the property, ho	owever no structures are affected at the	nis time.			
WTG# 9193611-9380481-ASY						
F. PREPARER'S INFORMAT	ION					
NAME, ADDRESS, TELEPHO		r than Lender)		1	DATE OF DETERMINATION	
Western Technologies Group, LL PO Box 636 Somerville, NJ 08876	•	·			03/23/2018	
855-653-5663						

SFHDF - Form Page 1 of 1 FEMA Form 086-0-32 (06/16)

NOTICE IS GIVEN TO: Borrower: Co-borrower: Determination Date: 03/23/2018

The Flood Disaster Protection Act of 1973, as amended, requires that federally regulated lending institutions shall not make, increase, extend, or renew any loan secured by improved real estate, or a mobile home located, or to be located, in an area that has been identified by the Director of the Federal Emergency Management Agency (FEMA) as an area having special flood hazards and in which flood insurance has been made available under the National Flood Insurance Act of 1968, through the National Flood Insurance Program (NFIP), unless the building or mobile home and any personal property securing such loan is covered for the term of the loan by flood insurance in an amount at least equal to the outstanding principal balance of the loan or the maximum limit of coverage made available under the Act with respect to the particular type of property, whichever is less.

NOTICE TO BORROWER ABOUT SPECIAL FLOOD HAZARD AREA STATUS

Notice of Property in Special Flood Hazard Area (SFH)

The building or mobile home securing the loan for which you have applied is or will be located in an area with special flood hazards. The area has been identified by the Director of FEMA as a SFHA using FEMA's Flood Insurance Rate Map or the Flood Hazard Boundary Map for the following community: Middletown Township

The area has at least a one percent (1%) chance of a flood equal to or exceeding the base flood elevation (a 100-year flood) in any given year. During the life of a 30-year mortgage loan, the risk of a 100-year flood in a SFHA is 26 percent (26%). Federal law allows a lender and borrower jointly to request the Director of FEMA to review the determination of whether the property securing the loan is located in a SFHA. If you would like to make such a request, please contact us for further information.

Notice of Property Not in Special Flood Hazard Area (SFHA)

The building or mobile home described in the attached instrument is not currently located in an area designated by the Director of FEMA as a SFHA. NFIP flood insurance is not required, but may be available. If, during the term of this loan, the subject property is identified as being in a SFHA, as designated by FEMA, you may be required to purchase and maintain flood insurance at your expense.

NOTICE TO BORROWER ABOUT FEDERAL DISASTER ASSISTANCE

Notice in Participating Communities

The community in which the property securing the loan is located participates in the NFIP. The Flood Disaster Protection Act of 1973, as amended, mandates federally insured or regulated lenders to require the purchase of flood insurance on all buildings being financed that are located in SFHAs of communities participating in the NFIP. The flood insurance must be maintained for the term of the loan. If you fail to purchase or renew flood insurance on the property, federal law authorizes and requires us to purchase the flood insurance at your expense.

- At a minimum, flood insurance purchased must cover the lesser of:
 - (1) the outstanding principal balance of the loan; or
 - (2) the maximum amount of coverage allowed for the type of property under the NFIP.
- Flood insurance coverage under the NFIP is limited to the building or mobile home and any personal property that secures your loan and not the land itself.
- Federal disaster relief assistance (usually in the form of a low-interest loan) may be available for damages incurred in excess of your flood insurance if your community's participation in the NFIP is in accordance with NFIP requirements.
- Although you may not be required to maintain flood insurance on all structures, you may still wish to do so, and your mortgage lender may still require you to do so to protect the collateral securing the mortgage. If you choose not to maintain flood insurance on a structure and it floods, you are responsible for all flood losses relating to that structure.

☐ Notice in Non-participating Communities

Flood insurance coverage under the NFIP is not available for the property securing the loan because the community in which the property is located does not participate in the NFIP. In addition, if the nonparticipating community has been identified for at least one year as containing a SFHA, properties located in the community will not be eligible for the federal disaster relief assistance in the event of a federally-declared flood disaster.

NOTICE IS GIVEN TO:	Loan Number:
Borrower:	Order Number: 9193611
Co-borrower:	Determination Date: 03/23/2018
NOTICE TO BORROWER ABOUT AVAILABILITY	OF PRIVATE FLOOD INSURANCE COVERAGE
through the NFIP or through an insurance company that particip coverage as a standard flood insurance policy under the NFIP monomers. You should compare the flood insurance coverage, deductions are the flood insurance coverage, deductions are the flood insurance coverage.	ough an insurance agent who will obtain the policy either directly ates in the NFIP. Flood insurance that provides the same level of ay be available from private insurers that do not participate in the tibles, exclusions, conditions, and premiums associated with flood and on behalf of private insurance companies and contact an insurance ance coverage.
NOTICE TO BORROWER ABOUT ESCROW REQU	JIREMENT FOR RESIDENTIAL LOANS
account is required for your loan, then you must pay your flood	emiums and fees for flood insurance that covers any residential as with special flood hazards. If your lender notifies you that an escrow insurance premiums and fees to the lender or its servicer with the same oan. These premiums and fees will be deposited in the escrow account,
Borrower's Signature/Date	Co-Borrower's Signature/Date

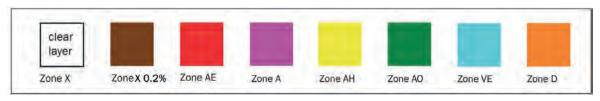






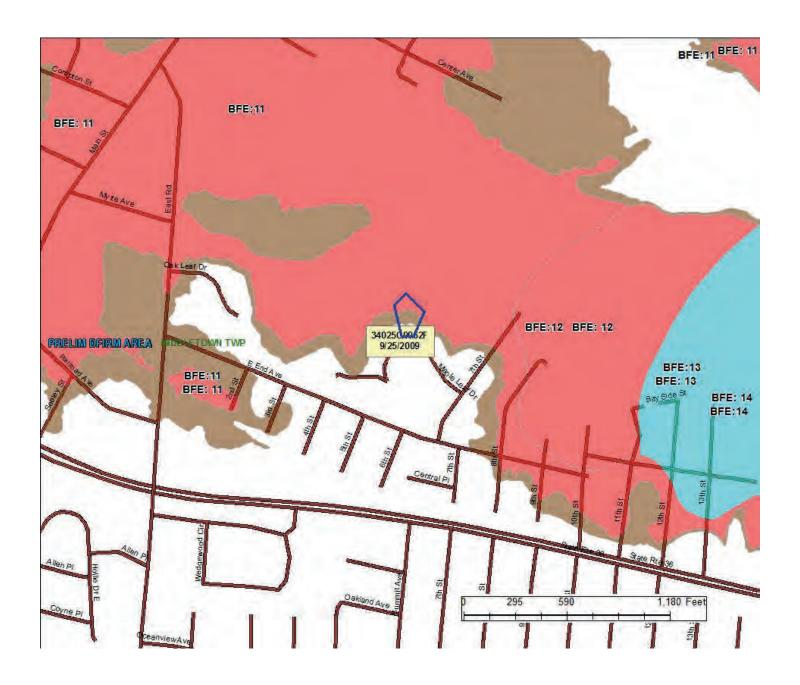
10 Main Dr Medford (Middletown Township), NJ 07718-1737 Block: 305 Lot: 102.17 *Changed for Privacy* NFIP Map Panel/Effective Date: 34025C0062F (09/25/2009)





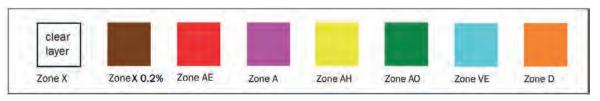






10 Main Dr Medford (Middletown Township), NJ 07718-1737 Block: 305 Lot: 102.17 *Changed for Privacy* NFIP Map Panel/Effective Date: 34025C0062F (09/25/2009)







Preliminary FEMA Data

-Advisory Base Flood Elevation Maps

- -FEMA Working Maps
- -Preliminary FIRMs



Advisory Base Flood Elevation Maps (ABFE)/FEMA Working Maps (FWM)/Preliminary FIRMs (PFIRM):

This page is included for informational purposes only. It has no effect on whether a property currently requires flood insurance or what the insurance rate would be. The map below depicts the most recent preliminary data released by FEMA.

-ABFE - advisory maps containing only coastal studies released for areas where recent storm events caused significant property loss. -FWM - second revision of advisory maps released after a more detailed coastal study. -PFIRM - Coastal and Inland study maps that are subject to final review (and possible revision) before they are made effective FIRMs.

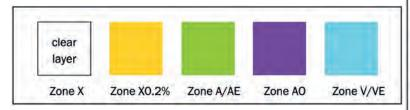
The current regulatory FIRMs are still the official source for determining Flood Insurance Requirements and Premiums. The new ABFE/FWM/PFIRM will aid local officials, builders, architects, insurance professionals, and property owners in making informed decisions about

** Property owners should check with their local building officials to fully understand requirements for using ABFE/FWM/PFIRM for rebuilding



10 Main Dr Medford (Middletown Township), NJ 07718-1737 Block: 305 Lot: 102.17 Changed for Privacy



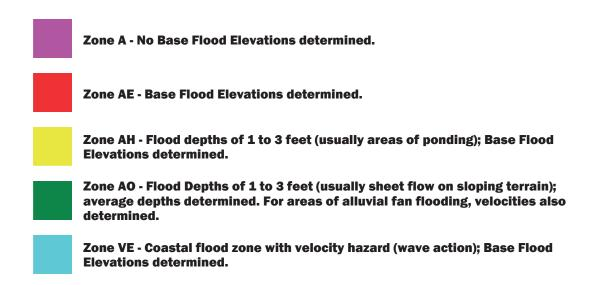


= ABFE or FWM base flood elevation in feet above sea level. Only applies to AE and VE zones. AO zones have base elevations of 3' or less. X and X 0.2% zones are low risk zones with no elevations.

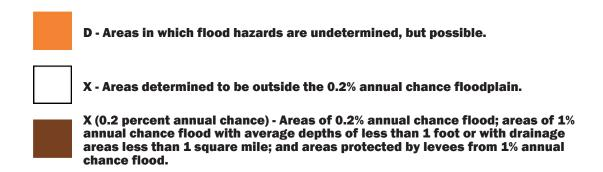




FEMA SFHAs (Special Flood Hazard Area designated zones)



Other Zones not designated SFHA (Special Flood Hazard Area)



Property Location						
10 MAIN DR, Medford 07718-1737						
1332 (Middletown Township), Block						
Property Information	Assessmen	t Data				
Class: Class: 2 - Residential	Total Value:	\$519,200.00				
Additional Lots:	Land Value:	Land Value: \$215,500.00				
Bld Description:	Improveme	nt Value: \$303,700.0	0			
Land Description: 97X195 IRR	% Improven	nent: 58.49				
Acreage: N/A	Special Tax	Special Tax Codes: G01				
Square Footage: 2305	Deductions	Deductions: Senior() Veteran() Widow() Surv. Spouse() Disabled()				
Zoning: , Usage:	Exemption:	Exemption: 0				
Year Constructed: 2004	Exemption	Exemption statute:				
Use Code: 0		2015 Rate: 2.207; 2015 Ratio: 100.0%; 2015 Taxes: \$11,026.17				
# Dwellings: 1		2.131; 2016 Ratio: 1		· · ·		
Census Tract: 8005		2.124; 2017 Ratio: 9				
Current Owner			Sale Data	¥ · · · · · · · · · · · · · · · · · · ·		
VICENTI SAM & JOY Changed fo	r Privacy		Date: 06/20	2013		
10 MAIN DR Changed for Privacy			Price: \$XXX			
Medford, NJ 07718-1737			Ratio: 1.16%	•		
Previous Owner:			Deed Book:	-		
Tievious Owner.			Deed Page:			
Latest Sales Detail			Deed rage:	000 1 1		
Recorded: 07/02/2013	Sales Price: \$XXX,000.0)O Door	rded: 02/04/2004	Sales Price: \$XXX,000.00		
Sales Date: 06/20/2013						
	Sales Ratio: 101.61%		Date: 11/24/2003	Sales Ratio: 13.43%		
Deed Book: 90220	Use Code:		Book: 83250	Use Code:		
Deed Page: 83410	Not Usable:		Page: 68400	Not Usable: 7		
Buyer	- Defendance	Buyer	DANI O MADOADE	T. Ohannan al fan Britanan		
VICENTI, SAM & JOY <i>Changed fo</i> 10 MAIN DR	or Privacy	10 MAIN D		T Changed for Privacy		
Medford, NJ 07718-1737		MIDDLETO				
Seller			Seller			
RICARDO, DAN & MARGARET			ERRARO BUILDE	RS LLC		
10 MAIN DR			XXX HIGHWAY 36	NO, EEO		
Medford, NJ 07718-1737			Red Bank, NJ 0770	1-5907		
106. 106.	\$8.27 \$ \$6.78' \$106.26 \$ \$106.27 \$106.	20 08WG. 100 85 0. 140	6.17/	C. ± 55 00 00 00 00 00 00 00 00 00 00 00 00		



STEP 1 Review Your MyFloodStatus Report

In Three Simple Steps

Start with an official Flood Determination Report from MyFloodStatus. Our reports will clearly identify the location of a habitable structure in relation to a Special Flood Hazard Area (SFHA), and include detailed, pinpoint accurate maps for visual verification.

STEP 2 Contact Our Experts

Got questions? Contact our Flood Resource Center. Our Certified Floodplain managers (CFMs) can review and explain the report, and advise on next steps available to you.

If a structure IS NOT located in an SFHA and has been misidentified by a mortgage or insurance company, our team can provide support, guidance and knowledge to help get an incorrect flood zone determination overturned.

If a structure IS located in an SFHA, our team can examine the data in detail and provide guidance on obtaining an Elevation Certificate (EC) and/or a Letter of Map Amendment (LOMA) if the potential to remove SFHA designation exists.


STEP 3 Order Additional Services

If an EC or LOMA are needed, our team can help. First, secure an elevation certificate from a licensed surveyor. We can then initiate your LOMA or eLOMA application using that EC and a copy of the most recently filed deed.

LOMA's and eLOMA's are processed outside of our system, carrying their own charges and time lines:

- LOMA application (6-8 weeks to process) \$150
- eLOMA application (1-10 business days) \$400

The experts from MyFloodStatus' Flood Resource Center will happily advise on next steps and costs.



Property address has been changed for privacy.

Contact Us to Learn More at 855-653-5663 or info@myfloodstatus.com

