

WESTERN TECHNOLOGIES GROUP Property PEEK Deluxe Report

Western Technologies Group, LLC (WTG) provides two guaranteed and insured reports:

- ✓ WTG Flood Zone Determination Report
- ✓ WTG Tidelands Report

These reports can be obtained through the websites: wtgroupllc.com, myfloodstatus.com and njpropertyfax.com (hereafter known as "WTG websites").

All other reports, data, images, maps and content provided by WTG (including information contained within the Property Peek Report TM) is provided on an 'as is' basis from publicly sourced data and is therefore not guaranteed for accuracy or completeness.

As an example, information provided on wetlands is based on GIS data provided by the State of New Jersey and is an approximation of wetlands areas. Determining exact wetlands types, boundaries, buffers, etc requires a trained professional to physically walk the property and complete a detailed analysis and present a report of findings.

The WTG websites and reports, including this Property Peek Report, are provided 'as is' without any implied warranty or condition of any kind. Licensor/user hereby disclaims all warranties, either express or implied, including without limitation the implied warranties or conditions of merchantability, fitness for a particular purpose, or non-infringement. All risk arising out of the use of the WTG websites and reports, this Property Peek Report TM and the accompanying data and maps is assumed by the user.

Western Technologies Group, LLC (WTG) may change or discontinue any aspect of its websites at any time without notice. Western Technologies Group, LLC (WTG) does not warranty or guarantee the accuracy, adequacy, quality, currentness, validity, completeness or suitability of any data for any purpose, that the data will be free of infection by viruses, Trojan horses or other contaminating or destructive properties or that the functions or services will be uninterrupted or error free or that defects will be corrected. The entire risk as to the quality, performance, and the accuracy, adequacy, completeness, currentness, validity and quality of any data is with the user.

Contact Us at 855-653-5663 or info@wtgroupllc.com







Table of contents

Page	Content
1	Cover page
2	Table of Contents
3	Disclaimer of Liability
4	Summary information
5	Property Data & Tax Map
6	Full Taxmap
7	Tax Map + Aerial
8	20 Year Tax Assessment History
10	Zoning
11	Aerials: 2015
12	Aerials: 1974
13	Aerials: 1930
14	Topography (20' contours)
15	Wetlands
16	Category One Streams
17	DEP Contaminated Sites
18	Soils
19	Farmland Preserved + NJ Open Spaces
20	Pinelands Management Area
21	Highlands Designated Areas
22	CAFRA
23	Sewer Services Areas





Disclaimer of Liability

Western Technologies Group, LLC (WTG) provides two guaranteed and insured reports - the Flood Determination and the Tidelands Report - through its websites - wtgroupllc.com, myfloodstatus.com and njpropertyfax.com (hereafter known as "WTG websites"). All other reports, data, images, maps and content provided by the company (including information contained within this Peek Report TM) is provided on an 'as is' basis from publicly sourced data and is therefore not guaranteed for accuracy or completeness. As an example, information provided on wetlands is based on GIS data provided by the State of New Jersey and is an approximation of wetlands areas. Determining exact wetlands types, boundaries, buffers, etc. requires a trained professional to physically walk the property and complete a detailed analysis and present a report of findings.

The WTG websites, including the Peek Report, are provided 'as is' without any implied warranty or condition of any kind. Licensor/user hereby disclaims all warranties, either express or implied, including without limitation the implied warranties or conditions of merchantability, fitness for a particular purpose, or non-infringement. All risk arising out of the use of the WTG websites, this Peek Report TM and the accompanying data and maps is assumed by the user. Western Technologies Group, LLC (WTG) may change or discontinue any aspect of its websites at any time without notice. Western Technologies Group, LLC (WTG) does not warranty or guarantee the accuracy, adequacy, quality, currentness, validity, completeness or suitability of any data for any purpose, that the data will be free of infection by viruses, Trojan horses or other contaminating or destructive properties or that the functions or services will be uninterrupted or error free or that defects will be corrected. The entire risk as to the quality, performance, and the accuracy, adequacy, completeness, currentness, validity and quality of any data is with the user.

Additional reports, services and products can be ordered at myfloodstatus.com.

For more information call 855-653-5663

- Flood Determination
- Tidelands Report
- Property Peek: Deluxe
- Elevation Certificate
- Letter of Map Amendment (LOMA)
- Electronic Letter of Map Amendment (eLOMA)





SUMMARY INFORMATION

20 Astro PI Denville Township, NJ 07834 Morris County Block 40001 Lot 6

Current owner:	MCL HOLDING CO LLC
Zoning:	Residential - RESIDENCE DISTRICT (R-1B) 98.476% and 2 other zones
Wetlands:	This property appears to be impacted by a Wetlands Area
Soils:	RkgBb - Ridgebury loam, 0 to 8 percent slopes, very stony 56.521% and 3 other types
Sewer Service:	Sewer Service Available: Yes Wastewater Management Planning Agency: Morris County BOCF

FLOOD DETERMINATION

Determining a structure's flood risk has become increasingly important in recent years. A WTG Flood Determination provides a comprehensive analysis of current Flood Insurance Rate Maps along with aerial photography overlays to ensure your flood status is accurate. Representing industry best practices, our insured flood determinations offer reliability and security for individuals and professionals alike.

Click here to order a Flood Determination from our public website www.myfloodstatus.com.

TIDELANDS REPORT

The State of New Jersey lays claim to all tidally flowed waters within the State. This "claim" is often overlooked and can prove to be costly to remove. A WTG Tidelands Report highlights any potential issues by determining if a property is subject to such a claim and by providing any claim instruments pertaining to a property. Find out if New Jersey has title interest in your land today.

Click here to order a Tidelands Report from our public website www.myfloodstatus.com.



Property data + Tax Map snippet

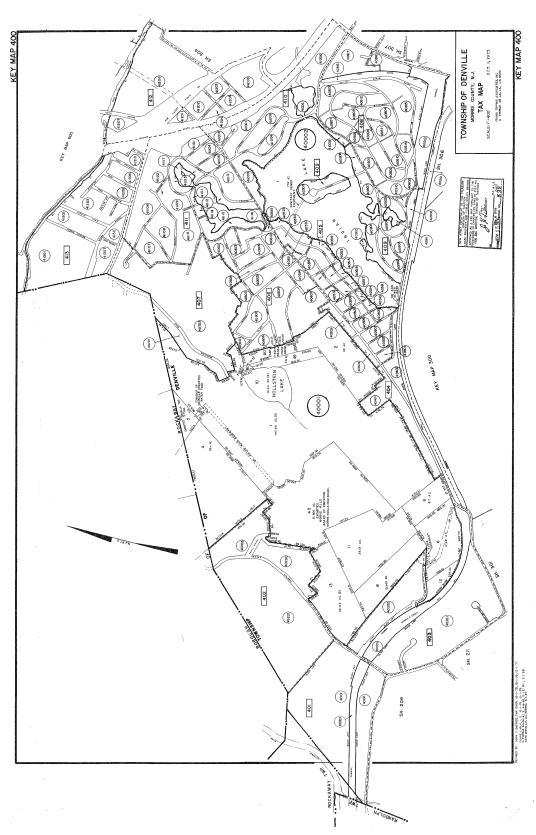


Property Information	: 40001, Lot: 6 Assessment Data			
Class: Class: 1 - Vacant Land	Total Value: \$448,50	00.00		
Additional Lots:	Land Value: \$448,50			
Bld Description:	Improvement Value:			
Land Description: 17.940 AC	% Improvement: 0.0			
Acreage: 17.94	Special Tax Codes:			
Square Footage: 0	Deductions: Senior()	Deductions: Senior() Veteran() Widow() Surv. Spouse() Disabled()		
Zoning: I-2, Usage: Exemption: 0				
Year Constructed: 0	Exemption statute:			
Use Code: 0		2018 Rate: 2.463; 2018 Ratio: 93.07%; 2018 Taxes: \$11,046.55		
# Dwellings: 0		2019 Rate: 2.486; 2019 Ratio: 93.01%; 2019 Taxes: \$11,149.71		
Census Tract: 414	2020 Rate: 2.512; 20	020 Ratio: 93.24%		66.32
Current Owner			Sale Data	
MCL HOLDING CO LLC			Date: 01/09/	2012
91 MELROSE RD			Price: \$1.00	
Mountain Lakes, NJ 07046-1132	2		Ratio: 44850	
Previous Owner:			Deed Book:	
Laterat Calan Day "			Deed Page:	00/5/
Latest Sales Detail	Colon Driver #4 00	Deer 1.1	00/44/2000	Colon Driver #4 00
Recorded: 01/09/2012	Sales Price: \$1.00	Recorded:		Sales Price: \$1.00
Sales Date: 01/09/2012	Sales Ratio: 66320000.0%	Sales Date Deed Book	: 07/08/2002	Sales Ratio: 53820000.0% Use Code:
Deed Book: 21945	Use Code: Not Usable:			
Deed Page: 75700 Buyer	INULUSABLE.	Deed Page Buyer		Not Usable: 25
MCL HOLDING CO LLC 91 MELROSE RD		MAGI	IONE, THEODORI	∃J
Mountain Lakes, NJ 07046-1132	2	Fairfie	eld, NJ 07004-2503	
Seller		S	eller	
ROCHFORD EDWARD V SHER	RIFF		ELTSER, HAROLD	
MT LAKES, NJ			64 FRANKLIN AVE ockaway, NJ 07866	
Till little	8 (1) 40302 (3.543 AC (1))	28.0) AC		1122



Tax Map







Elevation: 2,400 feet (scale: 1" = 200 feet)







20 Year Tax Assessment History



Subject I	RO PL, DENVILLE 07834-			
Year	Property Info	Owner Info	Validation	Sales
2020	Block: 40001 Lot: 6 Class: Class: 1 - Vacant Land Acreage: 17.94	MCL HOLDING CO LLC 91 MELROSE RD Mountain Lakes, NJ 07046-1132	Land Value: \$448,500.00 Improvement Value: \$0.00 Total Value: \$448,500.00	Date: 01/09/2012 Price: \$1.00
Year	Property Info	Owner Info	Validation	Sales
2019	Block: 40001 Lot: 6 Class: Class: 1 - Vacant Land Acreage: 17.94	MCL HOLDING CO LLC 91 MELROSE RD Mountain Lakes, NJ 07046-1132	Land Value: \$448,500.00 Improvement Value: \$0.00 Total Value: \$448,500.00	Date: 01/09/2012 Price: \$1.00
Year	Property Info	Owner Info	Validation	Sales
2018	Block: 40001 Lot: 6 Class: Class: 1 - Vacant Land Acreage: 17.94	MCL HOLDING CO LLC 91 MELROSE RD Mountain Lakes, NJ 07046-1132	Land Value: \$448,500.00 Improvement Value: \$0.00 Total Value: \$448,500.00	Date: 01/09/2012 Price: \$1.00
Year	Property Info	Owner Info	Validation	Sales
2017	Block: 40001 Lot: 6 Class: Class: 1 - Vacant Land Acreage: 17.94	MCL HOLDING CO LLC 91 MELROSE RD Mountain Lakes, NJ 07046-1132	Land Value: \$448,500.00 Improvement Value: \$0.00 Total Value: \$448,500.00	Date: 01/09/2012 Price: \$1.00
Year	Property Info	Owner Info	Validation	Sales
2016	Block: 40001 Lot: 6 Class: Class: 1 - Vacant Land Acreage: 17.94	MCL HOLDING CO LLC 91 MELROSE RD Mountain Lakes, NJ 07046-1132	Land Value: \$448,500.00 Improvement Value: \$0.00 Total Value: \$448,500.00	Date: 01/09/2012 Price: \$1.00
Year	Property Info	Owner Info	Validation	Sales
2015	Block: 40001 Lot: 6 Class: Class: 1 - Vacant Land Acreage: 17.94	MCL HOLDING CO LLC 91 MELROSE RD Mountain Lakes, NJ 07046-1132	Land Value: \$663,200.00 Improvement Value: \$0.00 Total Value: \$663,200.00	Date: 01/09/2012 Price: \$1.00
Year	Property Info	Owner Info	Validation	Sales
2014	Block: 40001 Lot: 6 Class: Class: 1 - Vacant Land Acreage: 17.94	MCL HOLDING CO LLC 91 MELROSE RD Mountain Lakes, NJ 07046-1132	Land Value: \$663,200.00 Improvement Value: \$0.00 Total Value: \$663,200.00	Date: 01/09/2012 Price: \$1.00
Year	Property Info	Owner Info	Validation	Sales
2013	Block: 40001 Lot: 6 Class: Class: 1 - Vacant Land Acreage: 17.94	MCL HOLDING CO LLC 91 MELROSE RD Mountain Lks, NJ 07046-1132	Land Value: \$663,200.00 Improvement Value: \$0.00 Total Value: \$663,200.00	Date: 01/09/2012 Price: \$1.00
Year	Property Info	Owner Info	Validation	Sales
2012	Block: 40001 Lot: 6 Class: Class: 1 - Vacant Land Acreage: 17.94	MCL HOLDING CO LLC 91 MELROSE RD MT LAKES, NJ-1638	Land Value: \$663,200.00 Improvement Value: \$0.00 Total Value: \$663,200.00	Date: 01/09/2012 Price: \$1.00
Year	Property Info	Owner Info	Validation	Sales
2011	Block: 40001 Lot: 6 Class: Class: 1 - Vacant Land Acreage: 17.94	MCL HOLDING CO LLC 91 MELROSE RD MT LAKES, NJ-1638	Land Value: \$663,200.00 Improvement Value: \$0.00 Total Value: \$663,200.00	Date: 01/09/2012 Price: \$1.00
Year	Property Info	Owner Info	Validation	Sales
2010	Block: 40001 Lot: 6 Class: Class: 1 - Vacant Land Acreage: 17.94	DI MARCO HOLDINGS LLC 15 COVE PL Mountain Lks, NJ 07046-1638	Land Value: \$663,200.00 Improvement Value: \$0.00 Total Value: \$663,200.00	Date: 10/18/2001 Price: \$250,000.00



20 Year Tax Assessment History



Year	Property Info	Owner Info	Validation	Sales
2009	Block: 40001 Lot: 6 Class: Class: 1 - Vacant Land Acreage: 17.94	DI MARCO HOLDINGS LLC 15 COVE PL Mountain Lakes, NJ 07046-1638	Land Value: \$663,200.00 Improvement Value: \$0.00 Total Value: \$663,200.00	Date: 10/18/2001 Price: \$250,000.00
Year	Property Info	Owner Info	Validation	Sales
2008	Block: 40001 Lot: 6 Class: Class: 1 - Vacant Land Acreage: 17.94	DI MARCO HOLDINGS LLC 11 NORTH POCONO RD Mountain Lakes, NJ 07046-1508	Land Value: \$663,200.00 Improvement Value: \$0.00 Total Value: \$663,200.00	Date: 10/18/2001 Price: \$250,000.00
Year	Property Info	Owner Info	Validation	Sales
2007	Block: 40001 Lot: 6 Class: Class: 1 - Vacant Land Acreage: 17.94	DI MARCO HOLDINGS LLC 11 NORTH POCONO RD Mountain Lakes, NJ 07046-1508	Land Value: \$663,200.00 Improvement Value: \$0.00 Total Value: \$663,200.00	Date: 10/18/2001 Price: \$250,000.00
Year	Property Info	Owner Info	Validation	Sales
2006	Block: 40001 Lot: 6 Class: Class: 1 - Vacant Land Acreage: 17.94	DI MARCO HOLDINGS LLC 11 NORTH POCONO RD Mountain Lakes, NJ 07046-1508	Land Value: \$538,200.00 Improvement Value: \$0.00 Total Value: \$538,200.00	Date: 10/18/2001 Price: \$250,000.00
Year	Property Info	Owner Info	Validation	Sales
2005	Block: 40001 Lot: 6 Class: Class: 1 - Vacant Land Acreage: 17.94	DI MARCO HOLDINGS LLC 11 NORTH POCONO RD Mountain Lakes, NJ 07046-1508	Land Value: \$538,200.00 Improvement Value: \$0.00 Total Value: \$538,200.00	Date: 10/18/2001 Price: \$250,000.00
Year	Property Info	Owner Info	Validation	Sales
2004	Block: 40001 Lot: 6 Class: Class: 1 - Vacant Land Acreage: 17.94	DI MARCO HOLDINGS LLC 11 NORTH POCONO RD Mountain Lakes, NJ 07046-1508	Land Value: \$538,200.00 Improvement Value: \$0.00 Total Value: \$538,200.00	Date: 10/18/2001 Price: \$250,000.00
Year	Property Info	Owner Info	Validation	Sales
2003	Block: 40001 Lot: 6 Class: Class: 1 - Vacant Land Acreage: 17.94	DI MARCO HOLDINGS LLC 164 FRANKLIN AVENUE Rockaway, NJ 07866-3408	Land Value: \$538,200.00 Improvement Value: \$0.00 Total Value: \$538,200.00	Date: 10/18/2001 Price: \$250,000.00
Year	Property Info	Owner Info	Validation	Sales
2002	Block: 40001 Lot: 6 Class: Class: 1 - Vacant Land Acreage: 17.94	MAGLIONE, THEODORE J 285 PASSAIC AVENUE FAIRFIELD, NJ 07004-1506	Land Value: \$538,200.00 Improvement Value: \$0.00 Total Value: \$538,200.00	Date: 07/08/2002 Price: \$1.00
Year	Property Info	Owner Info	Validation	Sales
2001	Block: 40001 Lot: 6 Class: Class: 1 - Vacant Land Acreage: 18.72	DI MARCO HOLDINGS LLC 164 FRANKLIN AVENUE ROCKAWAY, NJ 07866-1506	Land Value: \$170,300.00 Improvement Value: \$0.00 Total Value: \$170,300.00	Date: 10/18/2001 Price: \$250,000.00



Elevation: 3,600 feet (scale: 1" = 300 feet)





Residential - RESIDENCE DISTRICT (R-1B) 98.476%

Residential - PLANNED AGE-RESTRICTED COMMUNITY DISTRICT (PARC) 1.319%

Other - RIGHT OF WAY (ROW) 0.204%





Aerials: 2015

Elevation: 8,400 feet (scale: 1" = 700 feet)








Elevation: 8,400 feet (scale: 1" = 700 feet)







Aerials: 1930

Elevation: 8,400 feet (scale: 1" = 700 feet)













Elevation: 2,400 feet (scale: 1" = 200 feet)







Legend

This property appears to be impacted by a Wetlands Area as designated by the State of New Jersey. However, for more information contact Western Technologies Group (908-725-1143). Wetlands on the property:

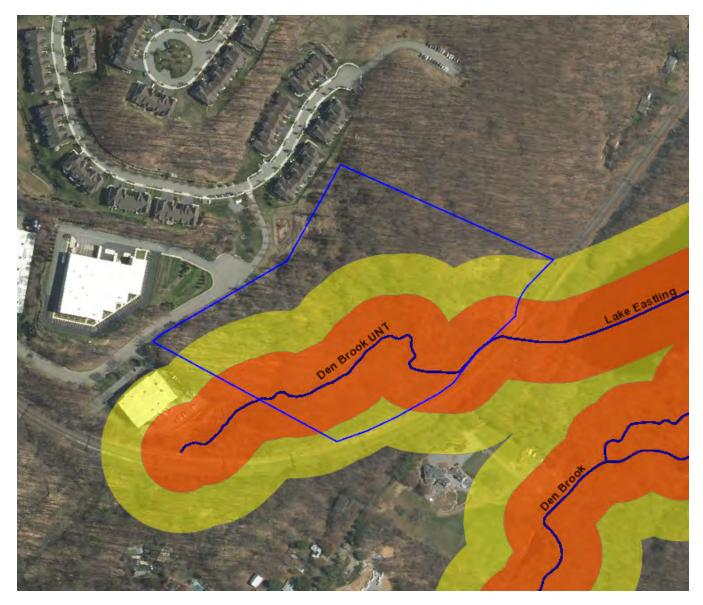
DWM-DECIDUOUS WOODED WETLANDS 33.1%

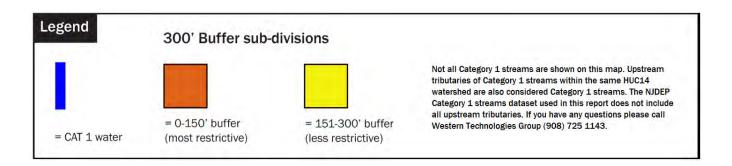


Category One Streams

Elevation: 2,400 feet (scale: 1" = 200 feet)











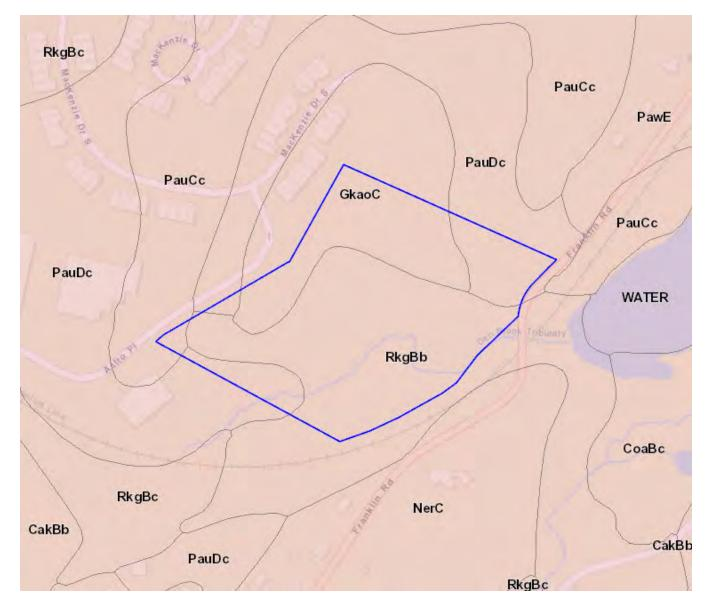






Elevation: 7,200 feet (scale: 1" = 600 feet)





Legend

RkgBb - Ridgebury loam, 0 to 8 percent slopes, very stony 56.521% GkaoC - Gladstone gravelly loam, 8 to 15 percent slopes 26.619% PauDc - Parker-Gladstone complex, 15 to 25 percent slopes, extremely stony

(SSURGO1 15.805%

PauCc - Parker-Gladstone complex, 0 to 15 percent slopes, extremely stony 1.055%

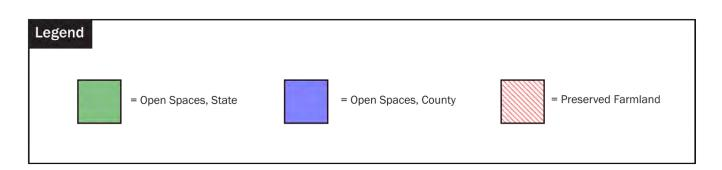


Farmland Preserved + NJ Open Spaces

Elevation: 7,200 feet (scale: 1" = 600 feet)





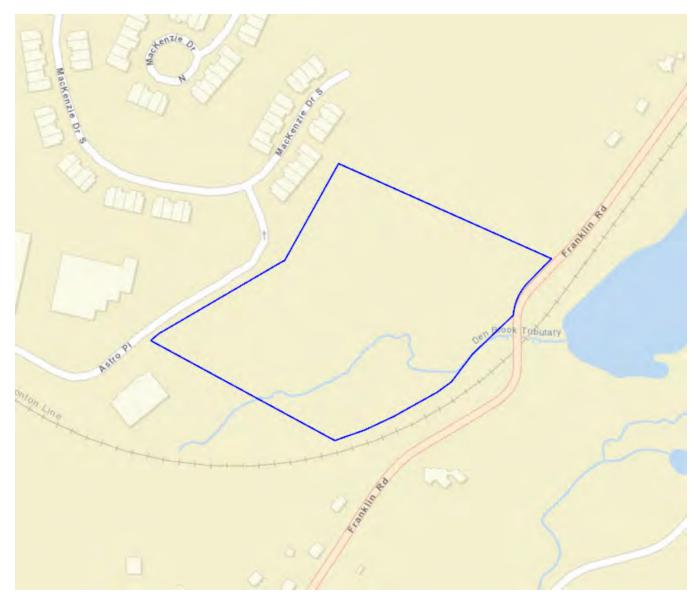


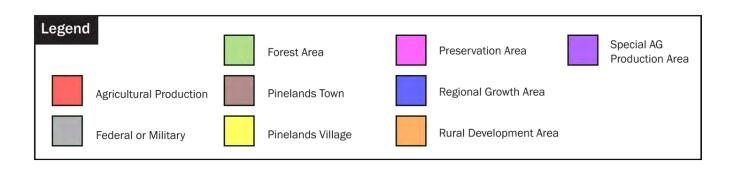


Pinelands Management Area

Elevation: 7,200 feet (scale: 1" = 600 feet)





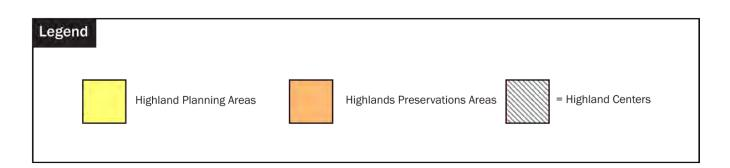




Highlands Designated Areas Elevation: 7,200 feet (scale: 1" = 600 feet)







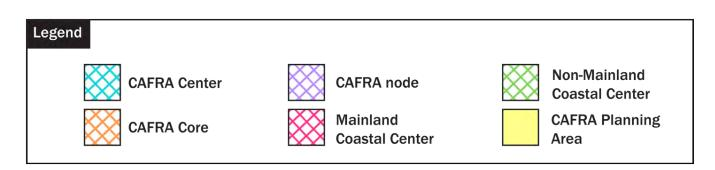


CAFRA (Coastal Area Facility Review Act)

Elevation: 3,600 feet (scale: 1" = 300 feet)







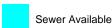


Sewer Services Areas

Elevation: 7,200 feet (scale: 1" = 600 feet)







Legend Sewer Service Available: Yes (shaded in light blue).					
Wastewater Treatment Plant	Wastewater Management Planning Agency	Service Discharge Type	NJPDES Permit		